
PRESQUE ISLE COUNTY, MICHIGAN

Accountability & Transparency Report

Performance Dashboard



© 2022 MGT 2343 Delta Road Bay City, Michigan 48706 989.316.2220

mgt consulting.com



Table of Contents

Fiscal Stability Indicators	
2 Year Comparisons	3
Multiple Year Trends	5
Economic Strength Indicators	
2 Year Comparisons	9
Multiple Year Trends	10
Public Safety Expenditures and Crime Statistics	
2 Year Comparisons	12
Multiple Year Trends	13
Infrastructure – Roads & Bridges, Safety, and Conditions	
2 Year Comparisons	14
Multiple Year Trends	16
Quality of Life	
Quality of Life Indicators	19
Recreation & Culture	
2 Year Comparisons	22
Multiple Year Trends	22
Population Demographics	
Racial Diversity	23
Multi-County Agencies	
District Health Department #4	24
Northeast Michigan Community Mental Health Authority	25



2 Year Comparisons

	FY19-20	FY20-21	% Change	Trend
General Fund Balance				
General Fund expenditures	\$ 5,886,699	\$ 5,885,130	0.0%	•
General Fund revenues	\$ 5,939,211	\$ 5,960,389	0.4%	
General Fund balance	\$ 1,008,108	\$ 1,083,366	7.5%	
General Fund balance, as % of expenditures	17.1%	18.4%	7.5%	
Governmental Funds				
Expenditures, all governmental funds, per capita	\$ 644.05	\$ 631.52	-1.9%	
Revenues, all governmental funds, per capita	\$ 640.24	\$ 659.91	3.1%	
Governmental funds, fund balance	\$ 1,919,328	\$ 2,279,464	18.8%	
Long-Term Debts - Governmental Funds				
Total governmental long-term debt obligations	\$ 1,061,045	\$ 835,187	-21.3%	•
Notes payable	854,585	665,137	-22.2%	
Interest	111,489	84,550	-24.2%	•
Vested sick leave	94,971	85,500	-10.0%	•
Governmental total long-term debt, per capita	\$ 81.73	\$ 65.83	-19.5%	1
Payment on long-term debt, due within one year	\$ 124,948	\$ 124,948	0.0%	\Leftrightarrow

Change is positive; Performance is improving
Change is negative; Performance is improving

Change is positive; Performance is neutral/not applicable

Change is neutral; Performance is neutral/not applicable

Change is positive: Performance is declining

↑ Change is negative; Performance is declining

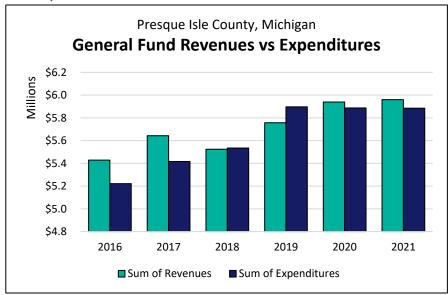
Change is negative; Performance is neutral/not applicable

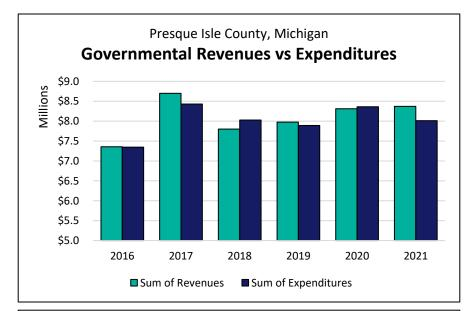


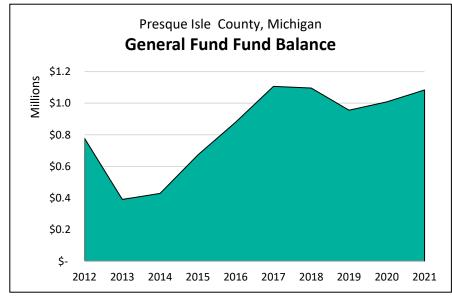
2 Year Comparisons - Continued

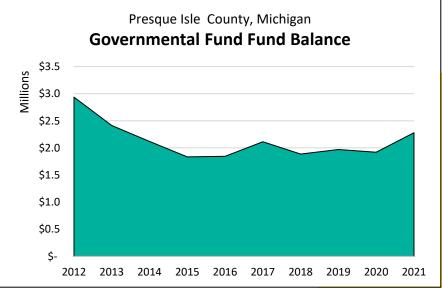
	FY19-20	FY20-21	% Change	Trend
MERS Defined Benefit Pension Plan				
Over- (Under-) funded defined benefit pension plan liability	\$ (5,765,861)	\$ (5,878,441)	2.0%	
Percent of defined benefit pension plan funded	61.9%	62.7%	1.3%	
Pension liability as a percent of General Fund revenue	97.1%	98.6%	1.6%	
Ratio of employees to retirees	0.827	0.896	8.3%	
Recognized pension expense	\$ 1,197,142	\$ 1,808,633	51.1%	
Annual contribution per actuarial valuation	\$ 566,712	\$ 652,680	15.2%	-
eposit Credit Risk				
Percent of bank balance exposed to risk (uninsured/uncollateralized)	91.6%	93.6%	2.2%	-
Governmental Investments				
Investments made	\$ -	\$ -	n/a	\Leftrightarrow
axable Valuation				
Taxable valuation of property (in \$1,000s)	\$ 683,931	\$ 704,539	3.0%	-
apital Assets				
Net governmental capital assets, less depreciation	\$ 2,146,781	\$ 2,062,678	-3.9%	•

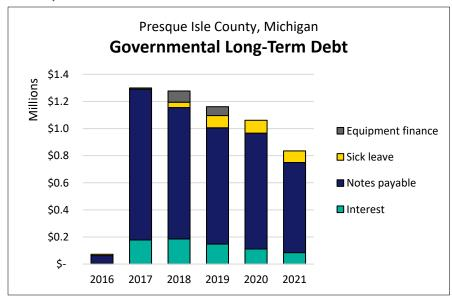
Multiple Year Trends

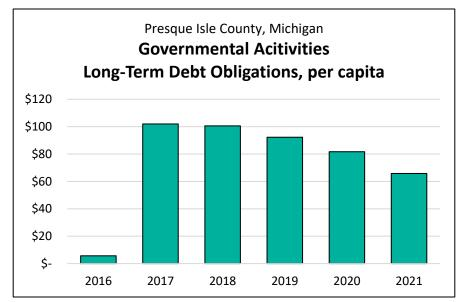


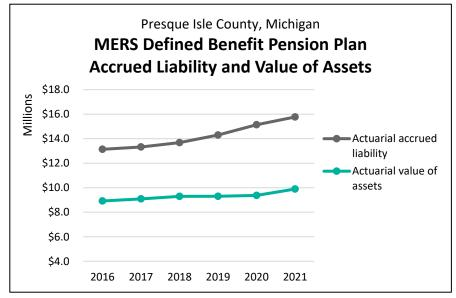


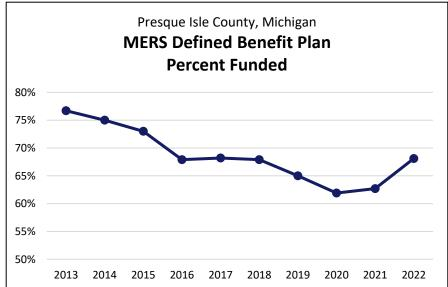


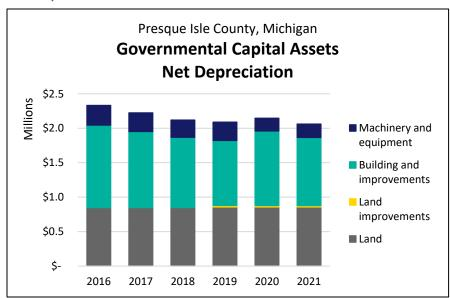


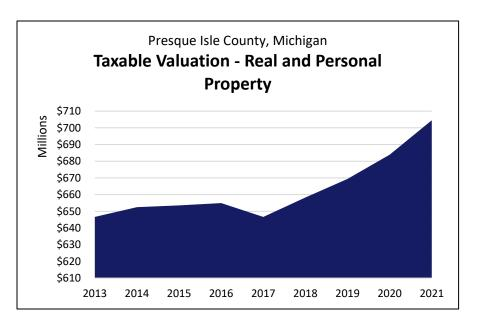
















Economic Strength Indicators

2 Year Comparisons

	2020	2021	% Change	Trend
Popu <mark>lation</mark>				
Presque Isle County population	12,982	12,687	-2.3%	•
	2019	2020	% Change	Trend
Age Distribution				
Under 5 years old	3.9%	3.9%	0.0%	\Leftrightarrow
Ages 5 - 17 years old	12.3%	11.9%	-3.3%	•
Ages 18 - 64 years old	53.2%	52.6%	-1.1%	•
Ages 65 years old and over	30.6%	31.6%	3.3%	-
Employment and Income				
Median household income	\$ 47,948	\$ 48,734	1.6%	
Per capita income	\$ 28,103	\$ 30,068	7.0%	
Unemployment rate	7.2%	6.4%	-11.1%	•
Percent living below poverty level	13.1%	13.4%	2.3%	-
Education				
Percent over 25 with Bachelor's degree or higher	17.9%	18.8%	5.0%	
Percent over 25, High School graduate or higher	89.6%	90.1%	0.6%	

Char Char

Change is positive; Performance is improving

Change is negative; Performance is improving

Change is positive; Performance is neutral/not applicable

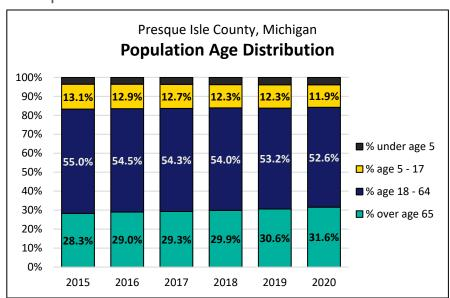
Change is neutral; Performance is neutral/not applicable

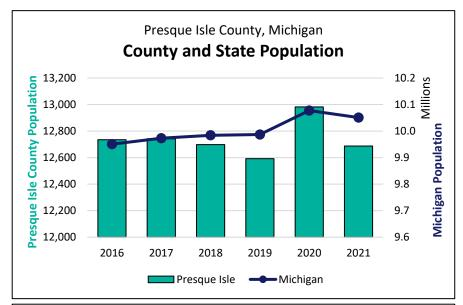
Change is positive: Performance is declining

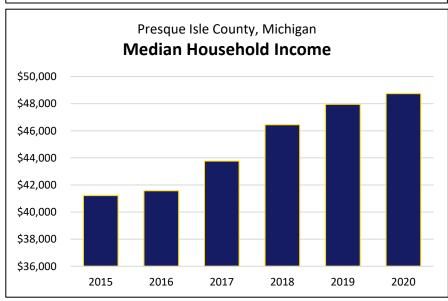
Change is negative; Performance is declining

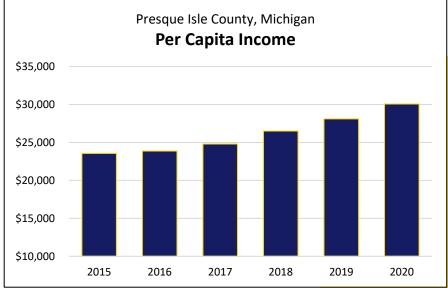
Change is negative; Performance is neutral/not applicable

Economic Strength Indicators

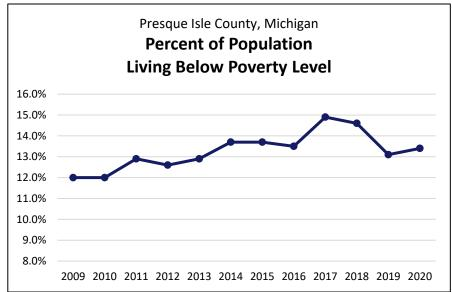


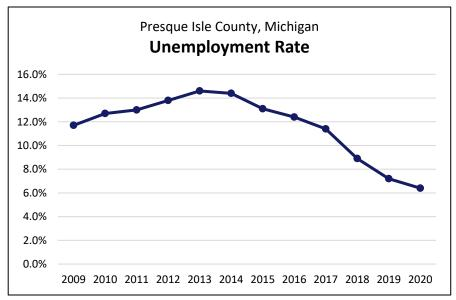


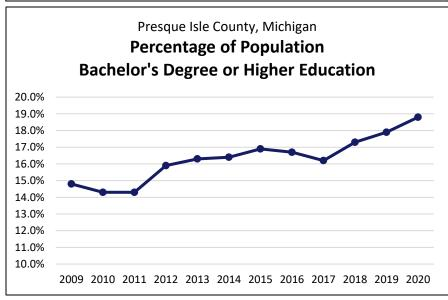


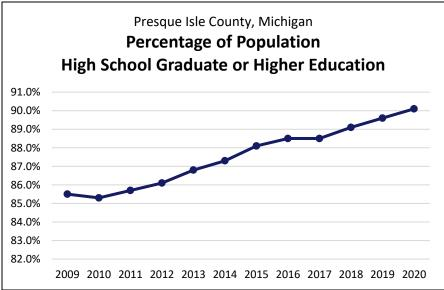


Economic Strength Indicators











Public Safety Expenditures and Crime Statistics

2 Year Comparisons

	FY19-20	FY20-21	% Change	Trend
Public Safety Expenditures				
Public Safety expenditures - General Fund	\$ 1,380,652	\$ 1,425,093	3.2%	
Public Safety's share of total General Fund expenditures	23.5%	24.2%	3.3%	
Public Safety expenditures - all governmental funds	\$ 1,718,041	\$ 1,795,239	4.5%	
Public Safety's share of total governmental expenditures	20.6%	22.4%	9.1%	
	2020	2021	% Change	Trend
Crime Statistics				
Crimes against persons	83	81	-2.4%	
Crimes against property	81	35	-56.8%	•
Crimes against society	69	66	-4.3%	•
All other crimes	78	45	-42.3%	•
Total number of incidents	311	227	-27.0%	•
Total incidents, per 1,000 population	23.96	17.89	-25.3%	•

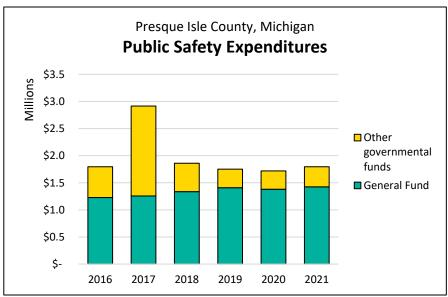
Change is positive; Performance is improving
Change is negative; Performance is improving
Change is positive; Performance is neutral/not applicable
Change is neutral; Performance is neutral/not applicable

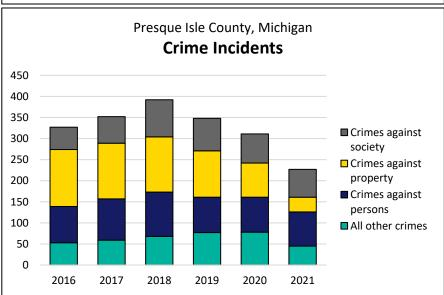
Change is positive: Performance is declining
Change is negative; Performance is declining

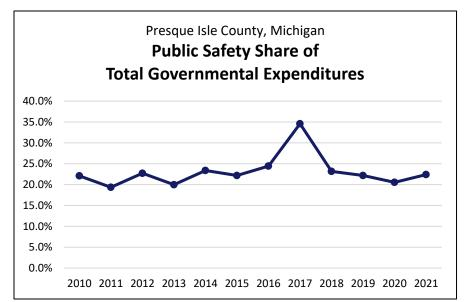
Change is negative; Performance is neutral/not applicable

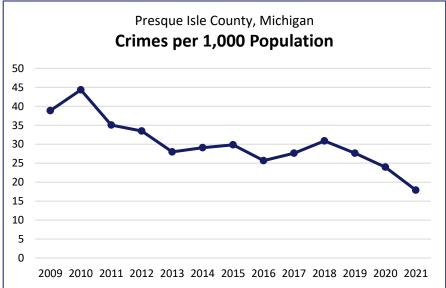
Public Safety and Crime Statistics

Multiple Year Trends











2 Year Comparisons

	2020	2021	% Change	Trend
County Road Commission expenditures*	\$ 5,075,122	\$ 6,712,728	32.3%	-
*no road expenditures in governmental funds				
Infrastructure - Bridges				
"Good" bridges	20	16	-20.0%	•
"Fair" bridges	15	18	20.0%	
"Poor" bridges	2	3	50.0%	
*	2019	2021	% Change	Trend
Road Conditions, Federal Aid lane miles, Road Commission Roads				
"Good" miles	123.8	149.4	20.7%	-
"Fair" miles	132.9	141.9	6.8%	
"Poor" miles	165.9	131.6	-20.7%	•
Road Conditions, Federal Aid lane miles, all roads				
"Good" miles	206.1	200.4	-2.8%	•
"Fair" miles	264.3	306.7	16.0%	-
"Poor" miles	170.9	134.6	-21.2%	•

^{*}NOTE: 2020 Road Condition reports were not published, due to COVID-19

Change is positive; Performance is improving
Change is negative; Performance is improving
Change is positive; Performance is neutral/not applicable
Change is neutral; Performance is neutral/not applicable

Change is positive: Performance is declining
Change is negative; Performance is declining
Change is pegative; Performance is pourtal/or

Change is negative; Performance is neutral/not applicable



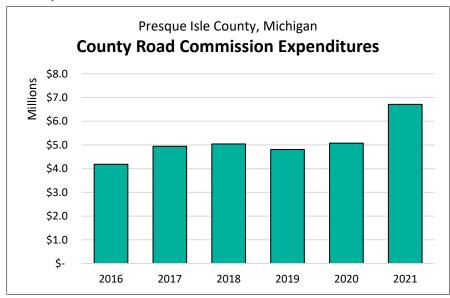
2 Year Comparisons - Continued

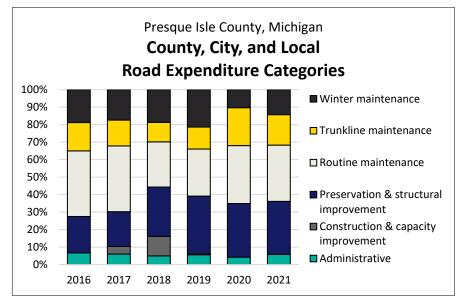
	2020	2021	% Change	Trend
Traffic Crashes				
Total traffic crashes	488	549	12.5%	
Injuries from crashes	42	41	-2.4%	•
Fatalities from crashes	2	3	50.0%	7
Alcohol- or drug-related crashes	18	19	5.6%	7
Crashes involving deer	377	418	10.9%	-
Licensed Drivers				
Total number of licensed drivers	10,831	11,005	1.6%	
Annual miles traveled	144,967,834	160,829,391	10.9%	*

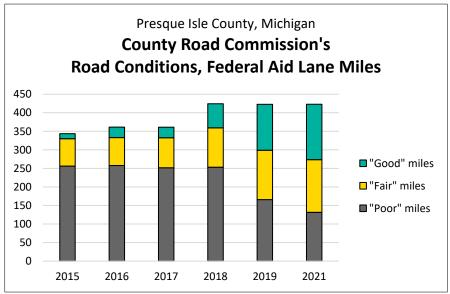
Change is positive; Performance is improving
Change is negative; Performance is improving
Change is positive; Performance is neutral/not applicable
Change is neutral; Performance is neutral/not applicable

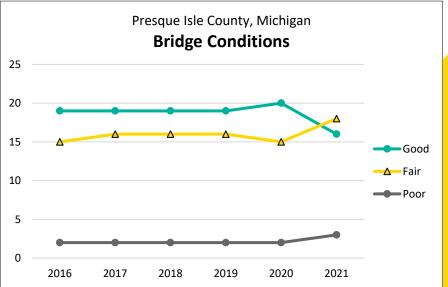
Change is positive: Performance is declining
Change is negative; Performance is declining
Change is negative; Performance is neutral/not applicable

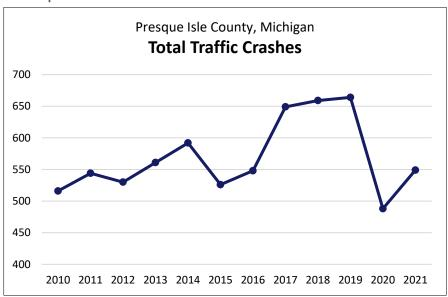
Multiple Year Trends

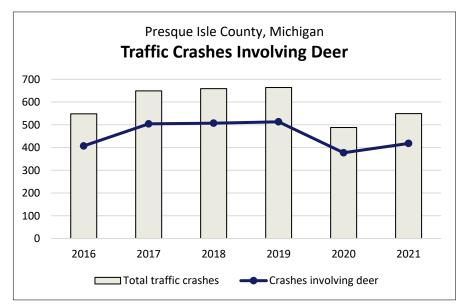


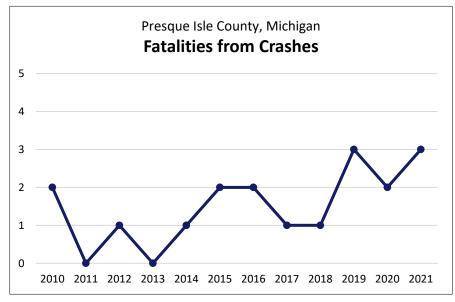


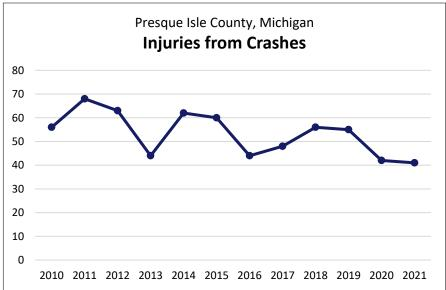


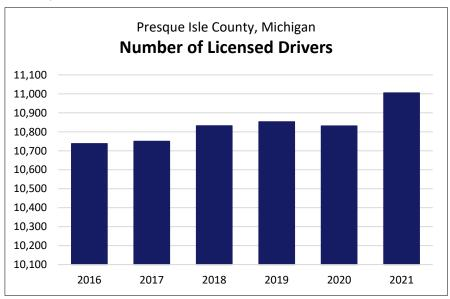


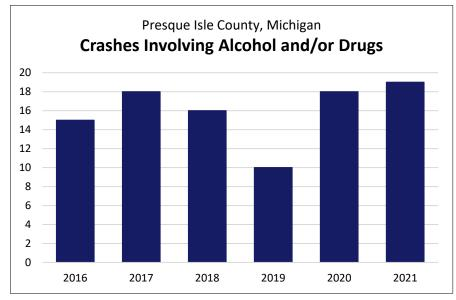


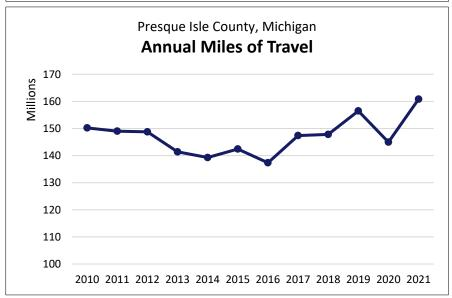
















Quality of Life

Indicators and General Statistics

Land Use

The total area of Presque Isle County is 2,573 square miles, of which 659 square miles are land and 1,914 square miles are water. The County has 72 miles of Lake Huron shoreline.

Lakes

There are over 80 lakes (over 15,000 acres of lakes) in Presque Isle County. The DNR provides maps for 46 of them on their website: www.michigan.gov/dnr/ The largest of these lakes are:

- Grand Lake, 5,660 acres
- Long Lake (shared with Alpena County), 5,652 acres
- Augusta Lake, 529.5 acres

State Forest

Mackinaw State Forest is over 717,500 acres of land in Presque Isle, Alpena, Antrim, Charlevoix, Emmet, Montmorency, and Otsego counties. There are four State Forest campgrounds within Presque Isle County:

- Shoepac Lake
- Tomahawk Creek
- Tomahawk Lake
- Ocqueoc Falls

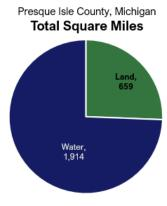
State Parks

There are four State Parks within the county, accounting for over 5,500 acres

- Thompson's Harbor State Park, 5,109 acres
- Hoeft State Park, 301 acres
- Onaway State Park, 158 acres
- Rockport State Park

State Recreation Areas

The Rockport Recreation Area, with a total of 4,237 acres, is shared with Alpena County on the southern border of Presque Isle County





Quality of Life

Indicators and General Statistics - Continued

County Park

The County maintains the 40 Mile Point Lighthouse Park, approximately 22 acres

Ocqueoc Outdoor Center, 23 acres on Ocqueoc Lake and managed by the County's MSU Extension, with bunk houses, classrooms, and other facilities. Used for camps, retreats, trainings, and outdoor recreation.

Trails

Over 200 miles of hiking, biking, and cross-country skiing trails, including:

- North Eastern State Trail, with a total length of 70 miles through Cheboygan, Presque Isle, and Alpena counties
- Mackinaw City Hawks Trail, with a total length of 60 miles through Cheboygan and Presque Isle counties
- Black Mountain Pathway, with a total length of 30 miles

Over 240 miles of ATV/ORV trails, including:

- Atlanta Trail, with a total length of 82 miles through Montmorency and Presque Isle counties
- High County Pathway, with a total length of 80 miles through Cheboygan, Otsego, Montmorency, and Presque Isle counties
- Black Lake Trail, with a total length of 38 miles through Cheboygan and Presque Isle counties

State Wildlife Management Areas

The Tomahawk Creek Flooding State Wildlife Management Area, 170 acres

Transportation

County Marinas

- There are 3 marinas along the Lake Huron shore

County Airports

- Rogers City County Airport – 1 runway, 8 hangers



Quality of Life

Indicators and General Statistics - Continued

Broadband Internet Access

As of September 30, 2021:

- 98.1% of households had access to >10Mbps broadband
- 65.6% of households had access to >25Mbps broadband
- 45.8% of households had access to >100Mbps broadband
- There are 6 broadband providers serving the county, and 75% of customers have access to 2 or more providers

Culture

Historical Markers and Places

- 14 sites registered with Michigan State Historic Preservation Office
- 11 locations on the National Registry of Historic Places
- 5 locations listed on both the State and National registers

Museums

- The Presque Isle County Historical Museum
- Great Lakes Lore Maritime Museum
- Millersburg Historic Depot
- Onaway Museum

Annual Festivals

- Rogers City Nautical Festival
- Posen Potato Festival
- Onaway 4th of July Parade



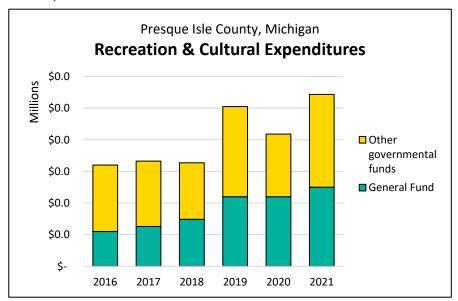
Recreation & Culture

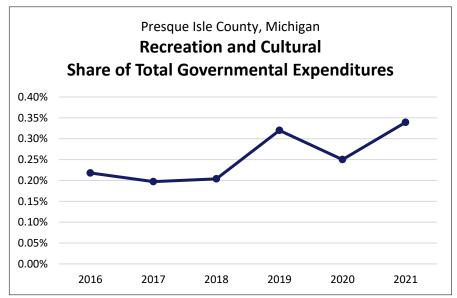
2 Year Comparisons

	FY	19-20	FY20-21	% Change	Trend
Recreation & Cultural General Fund Expenditures					
Recreation & Cultural expenditures	\$	11,000	\$ 12,500	13.6%	
Share of total General Fund expenditures		0.19%	0.21%	13.7%	
Recreation & Cultural Total Governmental Expenditures					
Recreation & Cultural expenditures	\$	20,906	\$ 27,178	30.0%	
Share of total governmental expenditures		0.25%	0.34%	35.7%	

Recreation & Culture

Multiple Year Trends

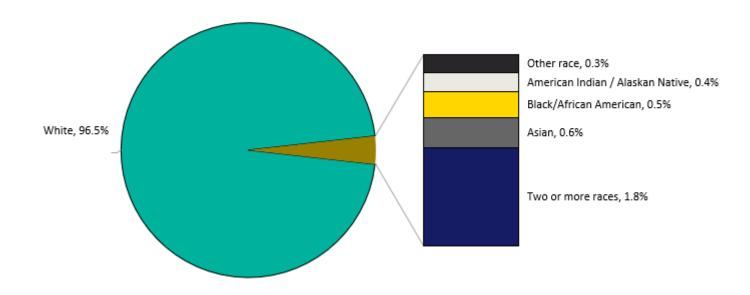







Population Demographics

Presque Isle County, Michigan **Racial Diversity**





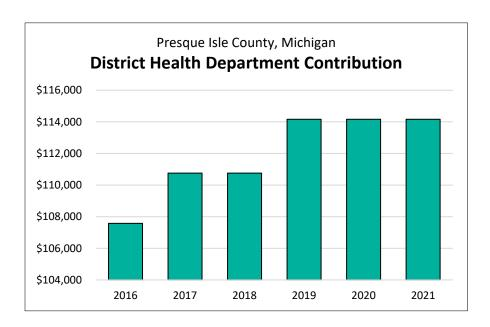
Multi-County Agencies

Agreements and Contributions

District Health Department # 4

- Joint operation with Alpena and Cheboygan counties
- All financial operations are recorded in Alpena County
- The funding formula requires Presque Isle County to provide approximately 18.1% of the budget appropriations requirement

	FY19-20		FY20-21	% Change	Trend
Annual contribution	\$	114,164	\$ 114,164	0.0%	\Leftrightarrow



Multi-County Agencies

Agreements and Contributions - Continued

Northeast Michigan Community Mental Health Authority

- Operated jointly with Alpena and Alcona counties
- All financial operations are recorded in Alpena County
- The funding formula requires Presque Isle County to provide approximately 21% of the budget appropriation requirement

	FY19-20	FY20-21	% Change	Trend
Annual contribution	\$ 49,764	\$ 49,764	0.0%	\Leftrightarrow

